

# Official Parking Plan

The official parking plan for the Tar Heel 10 Miler has been developed in close partnership with UNC Police and the Town of Chapel Hill. This plan will work so long as everyone is committed to following it closely. Thank you in advance for your cooperation. See you at the start line!

To expedite pre-race parking, UNC Police and our professional parking attendants, with support from volunteers, will manage the pre-race parking logistics for the Tar Heel 10 Miler in order to ensure that this important part of race morning goes as smoothly as possible and so that everyone arrives at the start line in time and without undue stress.

### The 3 things you MUST know:

- 1. You must plan to arrive and be parked <u>by 6:30 AM</u> in order to avoid UNC Hospital shift change traffic and to give yourself time to arrive at the start line by 7:00 AM. The 4-mile race starts at 7:15 AM; the 10-mile race starts at 7:45 AM.
- 2. In order to minimize congestion on major inbound routes, you will be asked to follow driving *directions based on your point of origin (home/hotel)*. See pages 2 & 3.
- 3. You must follow the instructions of parking professionals and parking volunteers to expedite parking. As parking decks/lots fill up, they will direct you to available parking.

If you can find alternative means of transportation on race morning, please do so. There are plenty of bike racks on campus. Also, please consider carpooling!

### **Table of Contents:**

Pages 2 & 3: Driving Directions Based on Point of Origin (home/hotel)

Page 4: Parking on the UNC Campus

Page 5: Parking in Downtown Chapel Hill

Page 6: Ride Share Drop-off Locations

PLEASE CARPOOL!

ARRIVE

AT

6:30 AM!

Questions? email info@tarheel10miler.com

Route 54 and 15/501 (Fordham Blvd) will be VERY congested on race morning. PLEASE use the driving directions based on your **point of origin** (home/hotel).



# RACE DAY PARKING

### DRIVING DIRECTIONS - BASED ON POINT OF ORIGIN

### From Hillsborough or west of Chapel Hill:

### Follow these directions:

- Take exit 266 from I-40 🔯

RIGHT on Martin Luther King Jr Blvd (Rt 86), MLK Jr Blvd becomes Columbia St

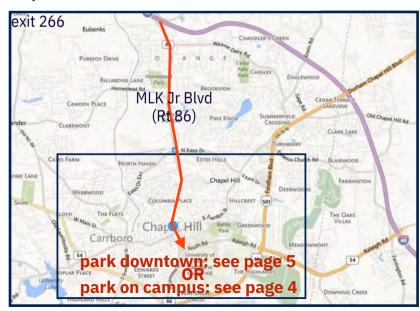
### PARK DOWNTOWN

### or continue

- RIGHT on Cameron Ave
- LEFT on Pittsboro St
- Cross Columbia St onto Manning Drive

### PARK ON UNC CAMPUS

### Map:



From Raleigh, Cary, or east of Chapel Hill OR From east Chapel Hill (east of 15-501/Fordham Blvd)

### Follow these directions:

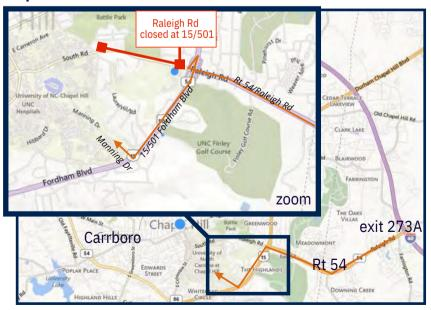
-exit 273 A from I-40

-Take Rt 54/Raleigh Rd then 15/501 towards Carrboro

-RIGHT on Manning Dr

PARK ON UNC CAMPUS

### Мар:



Route 54 and 15/501 (Fordham Blvd) will be VERY congested on race morning. PLEASE use the driving directions based on your **point of origin** (home/hotel).



# RACE DAY PARKING

### DRIVING DIRECTIONS - BASED ON POINT OF ORIGIN

From Chapel Hill *west* of MLK Jr. Blvd OR From Carrboro, Pittsboro, south of Chapel Hill

### Follow these directions:

-take 15/501 which to S. Columbia St -RIGHT on Manning Dr

PARK ON UNC CAMPUS

or continue on S. Columbia St

PARK DOWNTOWN

Note: If coming from NW Chapel Hill or Carrboro, you can also travel to Rosemary St & PARK DOWNTOWN

### Мар:



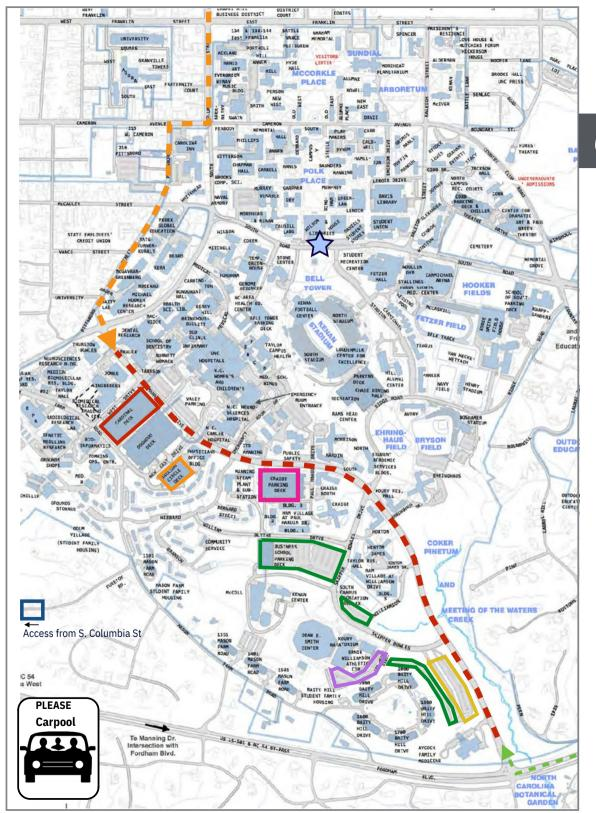
From Chapel Hill, east of MLK Jr Blvd OR From Durham, north of Chapel Hill

### **Follow these directions:**

-take 15/501 (Fordham Blvd) southbound -RIGHT on Manning Dr *PARK ON UNC CAMPUS* 

Map:







# RACE DAY PARKING

### UNC CAMPUS PARKING

	Cardinal Deck 1300 spaces Craige Deck 1500 Spaces
	Jackson Deck
	600 spaces
	Skipper Bowles & Business Lots
	1000 spaces
	Williamson Lot
	150 spaces
	Manning Lot
	500 spaces
	Jones Lot (300 Purefoy Rd)
	21 spaces
<b>✓</b>	Start Line - Bell Tower
M	South Rd & Stadium Drive
	Manning Drive
	Columbia St - Pittsboro St

All runners are advised to park no later than 6:30 AM to avoid traffic delays and UNC Hospital shift change traffic.

15/501 (Fordham Blvd)

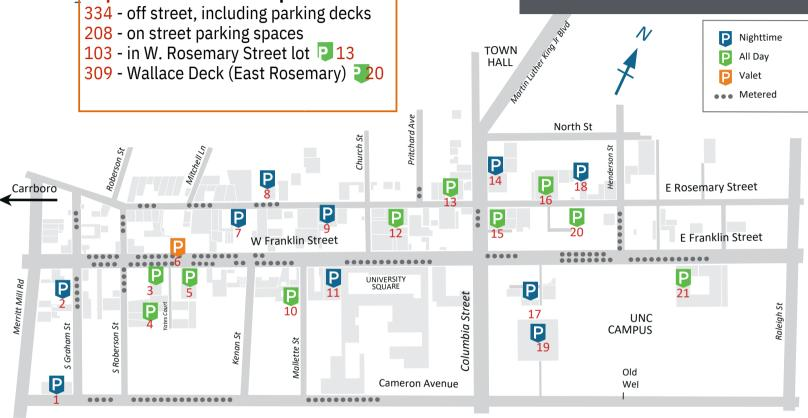
All runners are advised to park no later than <u>6:30 AM</u> to avoid traffic delays and UNC Hospital shift change traffic.

# spaces - Downtown Chapel Hill



## RACE DAY PARKING

### DOWNTOWN PARKING



#### WEST

- 1 Cameron/Graham St Lot (602 W Cameron St)
- Available after 5pm & weekends
- 2 Graham St Lot (108 S Graham St)
- Available after 6pm & weekends \$1.50/hr; Free after 8pm
- 3 427 West Franklin Lot (next to Lantern Restaurant)
  - Free after 8pm
- \$1.50/hr (4 hour max)
- 4 Courtyard Lot (access from S Roberson St)
  - Free after 8pm
- \$1 50/hr (4 hour max)
- 415 West Franklin Lot (next to 411 West)
- Free after 8pm
- \$1.50/hr (4 hour max)
- West Franklin Valet (400 W Franklin St)
- Mon-Sat, 5pm-9pm
- Free to participating restaurants; \$5 for others
- 440 South Lot (400 W Rosemary St)
- Available after 5pm & weekends
   440 North Lot (401 W Rosemary St)
- · Available after 5pm (not available 9pm-6am, Fri-Sat)

- 9 UNC Development Lot (307 W Rosemary St)
- Available after 5pr
- 10 Mallette Street Lot (106 Mallette St)
- Free after 8pm
- \$1.50/hr
- 11 University Square West Lot
- Available after 6pm Blue spaces only
- 12 140 West Parking Garage (access at 201 W Rosemary St) \$1.00/hr
- 13 West Rosemary Lot (104 W Rosemary St)
- Free after 8pm
- \$1.50/hr (4 hour max)

#### EAST

- 14 PNC/Sea Turtle Lot (164 N Columbia St)
- Available after 6pm
- 15 Rosemary/Columbia Lot (100 E Rosemary St)
- 75 cents/half-hour accepting cash & credit

- 16 CVS Plaza Parking Deck (125 E Rosemary St)
- \$1/hr
- 17 Porthole Alley Lot (behind 123 E Franklin St)
- Available after 5pm & weekends
- 18 BB&T Bank Lot (143 E Rosemary St)
- Available after 6pm
- 19 Swain Lot (access on E Cameron Ave)
- Available after 5pm & weekends
- 20 Wallace Parking Deck (150 E Rosemary St)
- 50 cents/half-hour accepting cash & credit
- 21 Morehead Planetarium Lot (250 E Franklin St)
- \$1.50/hr

#### Metered Parking

- Free after 6pm & all day Sunday
- \$1.50/hr accepting cash & credit (2 hour max)

All lots are free on Sunday except the Morehead Planetarium & 140 West Garage All paid lots accept coin and card #barkonthehill

www.parkonthehill.com



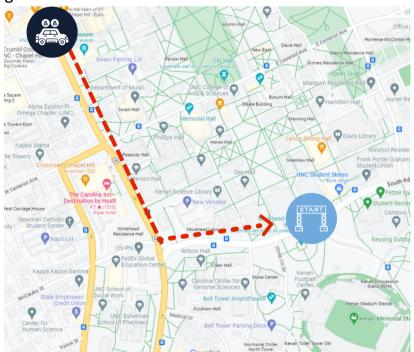


# RACE DAY PARKING

### RIDE SHARE DROP OFF LOCATIONS

**BEST Drop-Off Location**: Intersection of Franklin Street and South Columbia Street

Participants can then proceed down S. Columbia toward campus and turn left on South Road. Participants should plan to be dropped off before 6:30 AM to avoid road closures. Raleigh Road heading up to South Road will close at 5:00 AM, so there is no drop off from Raleigh Road.







Alternate Drop-off Location: Manning Drive between Paul Hardin Drive and Ridge Road

An additional drop-off option is on Manning Drive between Paul Hardin Drive and Ridge Road. Participants can then walk to Kenan Stadium down Ridge Road.

